

Maps of Falmouth

David Farnham The Falmouth Historical Society

May 25, 2022





Maps are snapshots in time

- Tell the story of the land and its people
- Often contain information found nowhere else
- Illuminate other written records

Maps hold the key to unlocking the stories of our families, our homes, and our town

- Whatever your topic of interest, sooner or later your research will take you to deeds
- Maps are indispensable when following a trail through land records







Atlases are a fabulous resource

- Often provide locations <u>and</u> names for homes and businesses
- Next: We're going on a guided tour of maps used by our volunteers
 - Use those maps to travel back in time to 1635







Google is a good place to start

- Google is serious about maps
- Google Maps Street View enables "armchair reconnaissance" and even some time travel
- General search



Maps

Street View of Museum

Falmouth Heritage Museum



Earth

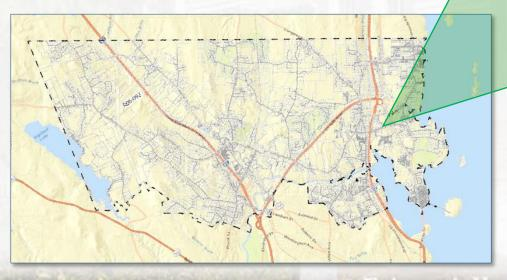
Street View Time Selection



Falmouth Town Plat (Current)

Next stop is the current town plat

- Official map of the town
- Lots of information
- Lots of tools



E.E.			η'
			2
	-		-
		2107	
			XX
			~

Library (with aerial view as the base map)

List Details	
Owner:	FALMOUTH TOWN OF
Location:	5 LUNT RD FALMOUTH, ME
Mblu:	U24/21///
Assessment:	\$3,750,900
Appraisal:	\$3,750,900
Acct#:	
PID:	3054
Primary Photo:	View
Google Maps Link:	View
Bing Maps Link:	View
Assessment	
Valuation Vear:	2021
Improvements:	\$3,498,800
Land:	\$252,100
Total: Clean & Green Land	\$3,750,900
Clean & Green Total	3,498,800
Appraisal	
Valuation Year:	2021
Improvements:	\$3,498,800
Land:	\$252,100
Total: Total Land Deferred:	\$3,750,900
Owner of Record	

Owner:	FALMOUT
Co-Owner:	FALMOUT MEMORI/ LIBRA
Address:	5 LUNT F FALMOUT ME 0410
Sale Price:	\$10,00
Sale Date:	Jul 27, 197
Book/Page:	4465/2:
Instrument:	
Certificate:	

Property Card from the Assessor's Database

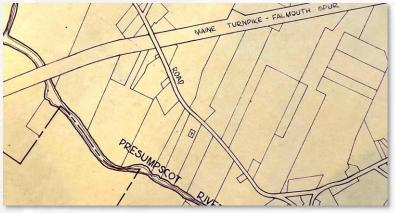
Images: Town of Falmouth



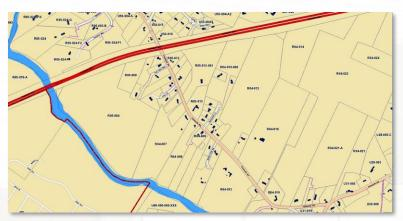
Falmouth Town Plat (1957)

Falmouth Public Works map from the Mid-20th century

- Portrays Falmouth before expansion from farmland to suburb
- Shows lots before many were subdivided or combined



Ca. 1957 Town Plat



2022 Town Plat

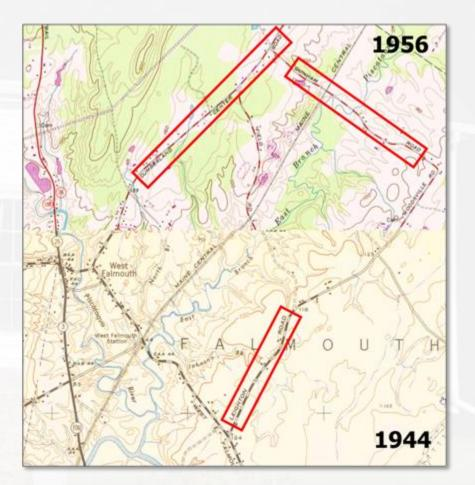
Not online; can be viewed at Falmouth Heritage Museum



Historic Topo Maps (1893-present)

US Geological Survey Topographic Maps

- Portrays Falmouth before expansion from farmland to suburb
- Shows roads and approximate locations of buildings
- 1957 topo maps pair with 1957 town plat





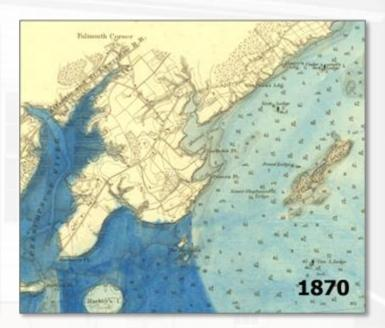
Historic Nautical Charts (1775-present)

US Coast & Geodetic Survey Charts & Des Barres Chart of Falmouth Harbour

- Intended for use by mariners
- Detailed and accurate depiction of coastline
- NOAA website isn't intuitive



Falmouth Heritage Museum



Link to C&GS charts: https://historicalcharts.noaa.gov/

Images: LOC and NOAA



Sanborn Map (1924)

Sanborn Map Company Fire Insurance Maps

- Covers only portions of Foreside
- Very detailed





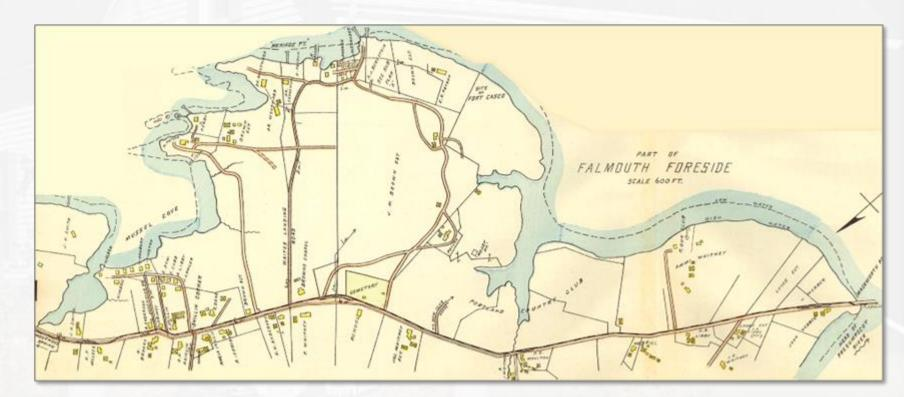


Richard's Atlas of Portland (1914)

Falmouth Heritage Museum

Portland atlas covers only the lower Foreside

• Detailed





Stuart's Atlas of Maine (1894)

Falmouth Heritage Museum

Maine atlas cover only the Foreside

- Only landmarks are shown
- Some items on this map are found nowhere else

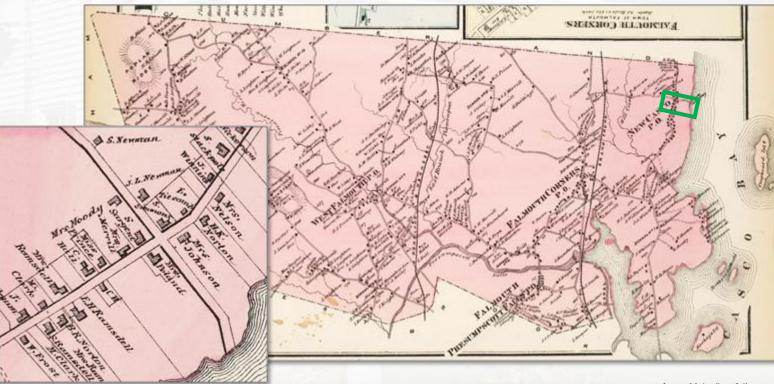




Atlas of Cumberland County (1871)

One of the most useful set of maps

- Falmouth
- New Casco
- Falmouth Corner
- Presumpscot Falls
- West Falmouth





Map of Cumberland County (1857)

Another one of the most useful maps

- First detailed map showing roads and most homes
- Falmouth and Falmouth Corner





Surveys of Falmouth Roads (1804-28)

Town Road Survey

- 1804 at MHS Brown Library
- 1828 online at Osher Map Library
- Roads are accurate; only selected buildings are shown and locations are approximate
- Infrastructure!!!







Images: Osher Map Library & Falmouth Memorial Libray

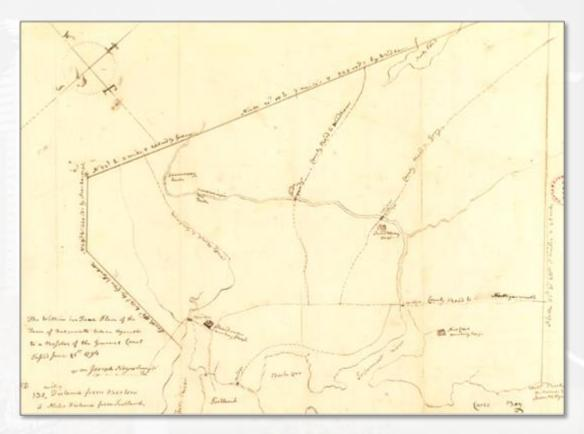


Plan of Falmouth (1794)

Falmouth Heritage Museum

Official survey of town submitted to General Court of Massachusetts

- Saccarappa and Deering were still part of Falmouth
- More infrastructure!!!

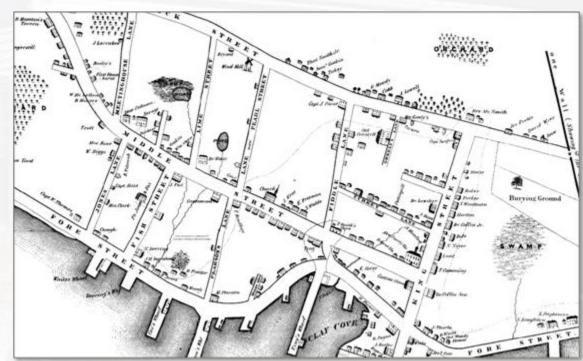




Falmouth Neck (1775)

Portland Peninsula when destroyed by the British

- Prepared by William Willis ca 1850
- Still part of Colonial Falmouth
- Shows where many prominent families lived; many of those families later moved to Falmouth





Proprietors Map (1732)

The Proprietors of Colonial Falmouth

- Formed in 1732 to resolve the chaos of land ownership after decades of war
- Re-baselined title to land in Falmouth
- Map is the companion to the threevolume Records of the Proprietors
- Map is the "Rosetta Stone" for making sense of early deeds
- Expertly imaged by OML using state-of-the-art equipment
- Some portions are illegible

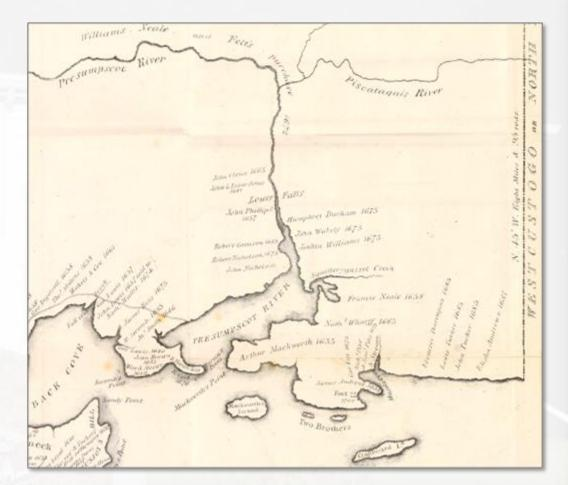




Ancient Falmouth (1630-1690)

Colonial Falmouth prior to its destruction by the French

- Prepared by William Willis ca 1850
- Shows where many early English settlers lived
- Does not show areas occupied by the Aucoscisco





Accessing the Maps

All but two maps are accessible online

- Links to maps are on FHS website: <u>https://thefhs.org/</u>
- Select "Research" tab
- Click on "Falmouth Historical Maps"

Don't try to download

- Open map in browser
- View in full-screen mode
- Zoom in for maximum detail
- Take a screen shot and save image

Corporate Sponsorship Members Only +	Falmouth Town Reports
Cooperate spectra and President Cooperate State	Falmouth History
Research - Falmouth Historical Maps	References Falmouth Family
	References
Here are links to maps that are helpful when researching the history of families or property in Fal copies hosted by major institutions because most of the maps are enormous. The full resolution	Faimouth Historical
formats that downloading and processing the entire map is impractical for many. Most researche	
map. We suppest displaying the map in full screen mode and zooming in to obtain the most deta	all with the best clarity. Capture
displayed image by taking a "screen shot" for processing by any photo editing software.	
Franker -	
Maps	
Willis Map of Ancient Falmouth from 1630 to 1690	Annual Fada
Miller Miller (1934) - Anadokasta Mananaho - Anakas	1
Willis, William (1834), Pendleton's Lithography, Boston Osher Map Library - Osher Atlas Collection	4
This map is a companion to Willis' History of Portland. It portrays English settlement of Ancient Falmouth prior to 1690.	SET 14/1
	0 00
Proprietors Map of 1732	
	Part Street
The Falmouth Proprietors (ca. 1732), Portland Osher Map Library - Sheet Map Collection - Maps at Falmouth Memorial Library	
Scroll down to bottom of page and select map at left.	Fright Comment
This map is a companion to the Records of the Proprietors (three bound volumes and three small	10
paper books) at the Cumberland County Registry of Deeds. The map portrays lots in the northern portion of Ancient Falmouth. It is the only detailed, contemporary map for the period. It is the	CHARTER PROPERTY
vital "Rosetta stone" for making sense of early deeds. The map was expertly imaged but not	15 336 G A. 1014



More About Maps

Maps excel at conveying information

Humans are "wired" to absorb visually

Maps are seldom authoritative

Likely to have more errors, more omissions, or be more outdated than textual information
Tend to be more accurate when money is involved

Our volunteers are ready to help you solve your mysteries!

• info@thefhs.org or (207) 781-4727

